

**Project Location:** Interstate 29 near exit 114 to three miles north of exit 133 in Brookings County and Moody County

Project Description: Variable Speed Limit Corridor

# **Project Number:** CR 0294(74)114, Brookings County and Moody County, PCN 080D


Public Meeting Information @

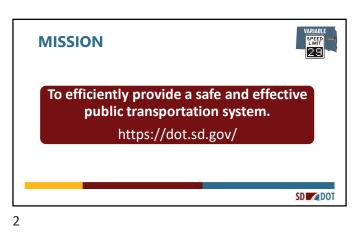
https://dot.sd.gov/projects-studies/projects/public-meetings#listItemLink 1980

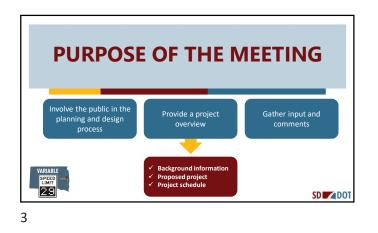


The South Dakota Department of Transportation gives public notice of its policy to uphold and assure full compliance with the non-discrimination requirements of Title VI of the Civil Rights Act of 1964 and related Nondiscrimination authorities. Title VI and related Nondiscrimination authorities stipulate that no person in the United States of America shall on the grounds of race, color, national origin, religion, sex, age, disability, income level or Limited English Proficiency be excluded from the participation in, be denied the benefits of, or be otherwise subjected to discrimination under any program or activity receiving Federal financial assistance.


Any person who has questions concerning this policy or wishes to file a discrimination complaint should contact the Department's Civil Rights Office at 605-773-3540.

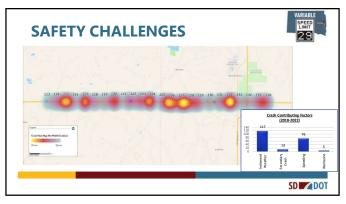


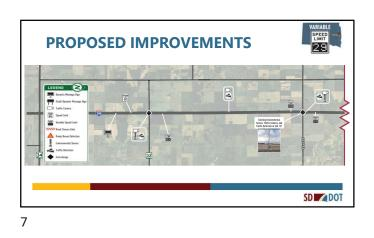


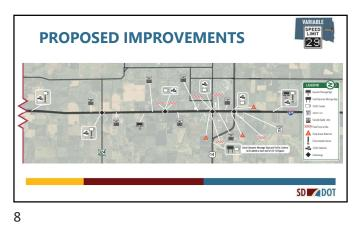




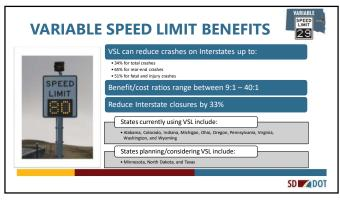







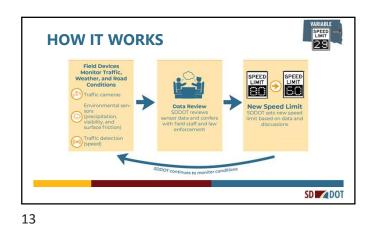



















16



## **Encroachments in ROW**

Federal Regulations (CFR 23.1) require that the State Highway Department (SDDOT) will be responsible for preserving such ROW free of all public and private installation, facilities, and encroachments.

No improvements shall be allowed to remain in the ROW unless they are deemed in the best interest of the pubic and will not impair the highway or interfere with the free and safe flow of traffic.

Encroachments are any private property or improvement in the public ROW that is not approved by permit such as:

- Landscaping items
- Fence
- Signs
- Buildings
- Etc.

SDDOT Staff will survey the project limits to identify all encroachments. Prior to the project being let to contract, landowners will be contacted by the SDDOT or City Government regarding how each encroachment will be addressed or handled. If it is determined that the removal of an encroachment is required, it will be the landowner's responsibility to remove the encroachment.

For additional information, please contact:

Matt Brey Area Engineer SDDOT Watertown Area Office 5000 U.S. Highway 212 Watertown, SD 57201 Phone: 605-882-5166 E-Mail: matt.brey@state.sd.us



Environmental, Social & Economic Impacts and Advanced Utility Coordination

#### Environmental, Social & Economic Impacts

- Project will comply with all state and federal environmental regulations.
- No splitting of neighborhoods will occur because of this project.
- Project will be coordinated with the following state and federal agencies:
  - SD Dept. of Environment & Natural Resources
  - SD Dept. of Game, Fish & Parks
  - o US Fish & Wildlife Service
  - State Historic Preservation Office
  - US Forest Service
- For additional information, please contact:

Chad Babcock Environmental Manager SDDOT Office of Administration 700 E. Broadway Ave. Pierre, SD 57501 Phone: 605-773-3309 E-Mail: Joanne.Hight@state.sd.us

#### **Advanced Utility Coordination**

Highway projects may require adjustments or relocation of existing utilities located along or crossing the highway project. The SDDOT has an "Advanced Utility Coordinating Process" in place that addresses all existing utility involvement. This process involves meeting with the utility owner and project designers to **review** any conflicts and determine the most cost-effective option of changing the design to avoid the existing utility or adjusting the utility. If the utility is required to relocate, all replacement utility easement acquisition and relocation work will be addressed and coordinated between the landowner and the utility company.

• For additional information, please contact:

Bronson Blow Utility Coordinator SDDOT Office of Road Design 700 E. Broadway Ave. Pierre, SD 57501 Phone: 605-773-3433 E-Mail: <u>Bronson.Blow@state.sd.us</u>



### **Public Comments**

Variable Speed Limit Corridor Interstate 29 from exit 114 to three miles north of exit 133 CR 0294(74)114, Brookings County and Moody County, PCN 080D

Name:	Date:
Address:	
	_and/or Cell #:
Written testimony will be included in the meeting re	cord.
Please submit comments by Friday, April 26, 2024, to	D:
Josh Larson	
McLaury Engineering, Inc.	
5032 S Bur Oak Place, STE 110	
Sioux Falls, SD 57108	
E-Mail Address: jlarson@mclauryengineering.co	)m